UAS-Based Inspection of Infrastructure

Chris Theisen Northern Plains UAS Test Site University of North Dakota







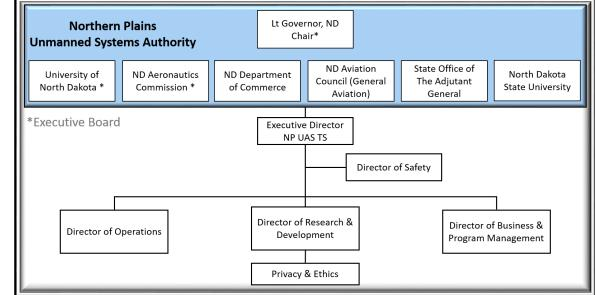
NP UAS TS Background

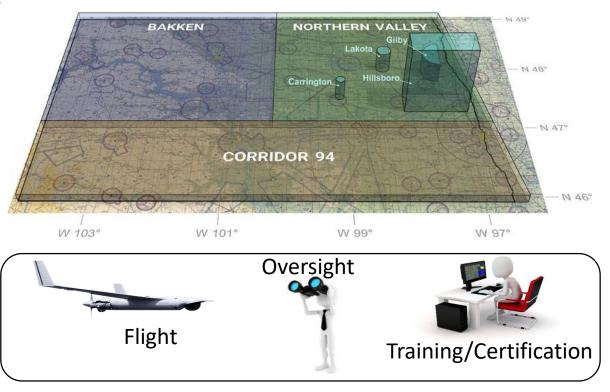
NORTH DAKOTA

- One of 7 FAA Selected UAS Test Site
- Mission

"Collaborate with FAA and industry partners to develop equipment, systems, rules, and procedures to safely integrate unmanned aircraft into the NAS without negatively impacting existing general or commercial aviation."

- Customized COAs
- Services
 - Flight Operations
 - Flight Oversight
 - Training
 - Consulting
 - Credentialing/Certification









Application Types

- Linear Infrastructure Inspections
 - Railway, powerlines, pipelines, roadways, etc.
- Point Infrastructure Inspections
 - Wind turbines, towers, building construction, etc.

Operational Considerations

- Rural vs Urban
- Distance from Structures
 - Horizontal and Vertical
- Environmental Conditions
 - Equipment and flight crew
 - Infrastructure





- Linear Infrastructure Inspection
- Usually operated at altitudes above or adjacent to the infrastructure
- Increased UAS endurance requirements




- Pulse Vapor 55
 - Rotary wing
 - Small UAS (<55 lbs)
 - Daisy-Chained Visual Observers



- Elbit Hermes 450
 - ~1000 lbs
 - Chase Plane Visual Observer

Point Infrastructure Inspection

- Usually operated in and around the structures
- Requires stability and precision
- UND Powerline Inspection Research
 - Collaborate with regional utility industry partners
 - Conduct sensor trade study for component inspections
 - Assess performance for close-up inspections (2016)
 - Demonstrate beyond visual line of sight surveys (2017)
- Flights to date
 - Freefly Alta 8
 - Rotary wing
 - Top-mounted sensor
 - Visual Line of Sight Operations
 - Flown within 10'-15' of structure, ~ 200' tall, in winds up to 20 kts



UND Dept. of Aviation and SkySkopes conducting test flights (Oct 2016)





NORTHERN PLAINS Point Infrastructure Inspection



- Building Construction
 - Variety of sUAS (<55 lbs)
 - Rotary wing
 - Operated 20-25 ft from building
 - Reduced wind limits by ¹/₂



Building Construction Inspections





- Roof Inspection (Insurance)
 - Rotary wing
 - Small UAS (<55 lbs)
 - Operated 10-20 ft above roof





- Evaluate operational environment
 - Urban vs Rural
 - Low Altitude vs High Altitude
- Monitor weather conditions to identify flight dates
 - Use standard online tools (~4-7 days in advance)
- Confirm flight conditions day prior
 - Ceilings, precipitation, wind, temperature
- Confirm UAS can operate in forecasted weather conditions
 - Onsite/nearest weather station conditions and pilot judgement determine go/no-go each flight

Weather Effects on UAS Infrastructure Ops



- Larger UAS Plan for weather similar to manned aircraft
- Small UAS Greater impact from weather
 - Wind eddies and microclimates in and around structures
 - UAS autopilot capability and excess power critical for stable flight in higher winds
- Adjust weather minimums
 - BVLOS flights
 - Flight close to structures
- Supporting equipment subjected to environmental conditions
 - Tablet/phones turn off during extreme weather
 - DAA/obstacle avoidance systems impacted by weather conditions
- Flight crew subjected to environmental conditions

Questions?



